

What Can We Do?

Apply the Power of Digital Geography

Protect Biodiversity




GIS

A Complete System for Understanding and Responding to Pandemics



Integrating All the Data, Activities and Missions . . . Empowering Collaborative Action

Health, Demographics and Statistics



Public Safety and National Security

Real-Time Officer Tracking **Spatiotemporal** Analytics Department of Public Saf

Marta Police

Sri Lanka

COMPSTAT Dashboard



North Carolina

Fire Operations Management



Fleet Management

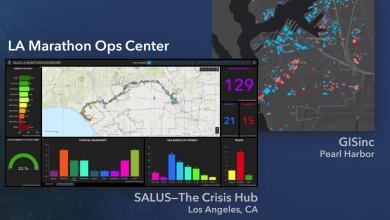
California



BCS

Charlotte, NC

Energy Security Framework



Emergency Management Center



Philadelphia


Preparing for and Responding to Disasters



Portals, Open Data and Engagement

Local Government Portals









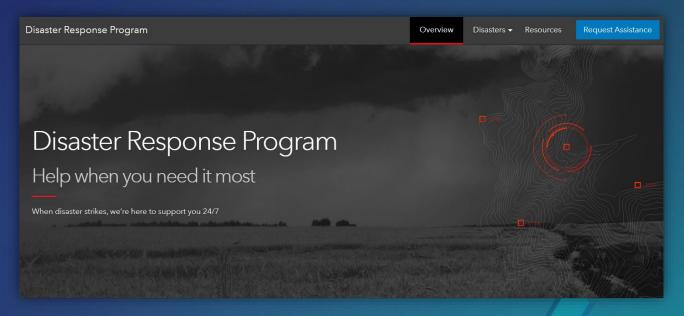
Esri was founded to help solve some of the world's most difficult problems.

When disaster strikes, we're here to support you.



We can help when your capacity is exceeded The DRP is available 24x7...

- ArcGIS Software
- Workflow Implementation
- Geospatial Data
- Technical Support



Request Assistance and Explore Resources:

www.esri.com/disaster

Request Assistance via Email:

disaster_help@esri.com

...to support your organization's response efforts



Health Facilities & Resources

Action

Cases

Vulnerable Population

Demographics

Provides A Framework And Process

> **COVID** - 19 Response



Decision-

Making

Equipment & Personnel Allocation

Engagement

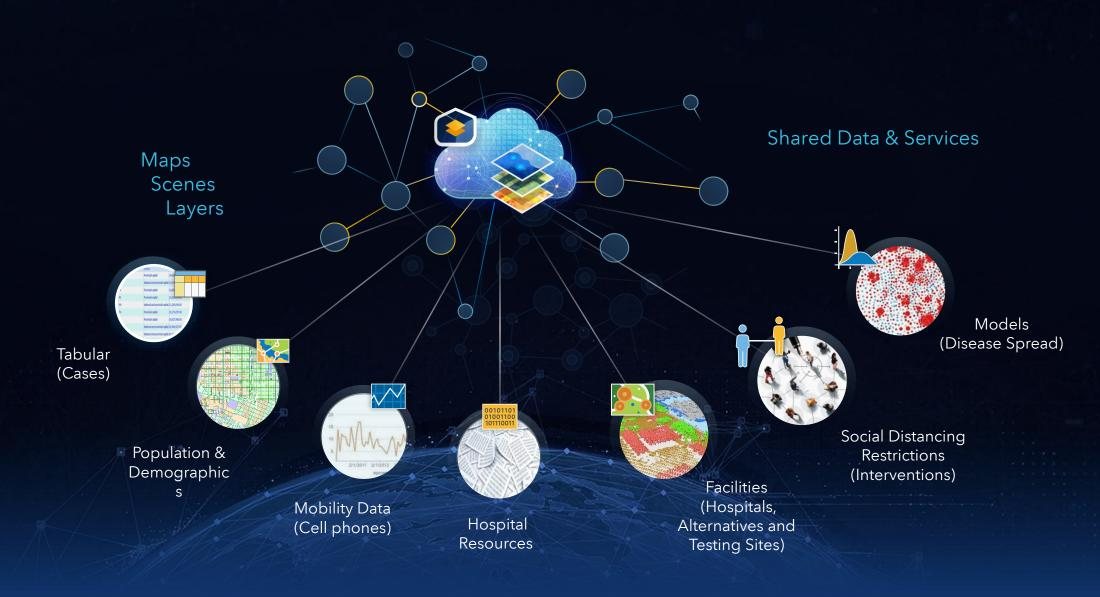
Data Driven & Science Based

An Integrated System for Managing COVID-19 Response

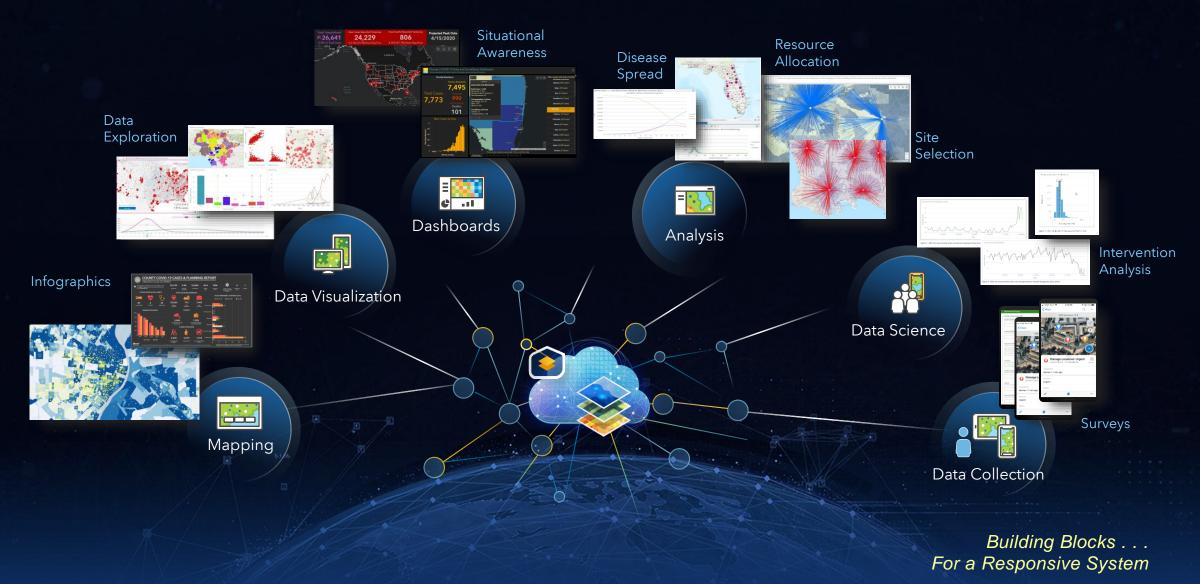


Model the spread and impact of disease

GIS Integrates All Types of Data



Delivering Powerful Capabilities Across Organizations



GIS Solutions for COVID-19 Response — Apps and Workflows



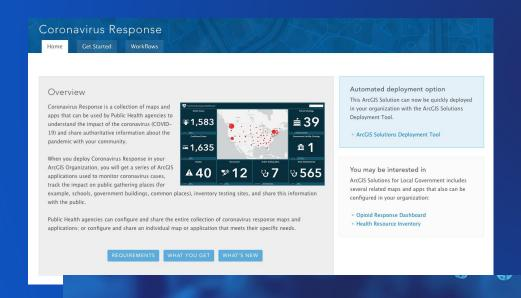
GIS Solutions for Business Continuity — Apps and Workflows

Executives & Incident Managers



Americas COVID-19 Hub and Applications

Milquiades Walther-Rodriguez



Americas COVID-19 HUB

Welcome to the Americas COVID-19 Hub. Here you can track the outbreak by viewing several dashboards

created and maintained by your local Esri Distributors. If you have a request or information you would like to

submit, please contact us.

Coronavirus Business Continuity

Coronavirus Business Continuity is a collection of maps and apps that can be used by businesses, utilities, and government agencies to maintain business operations and share authoritative information with customers and stakeholders

Overview

during the coronavirus (COVID-19) pandemic.

When you deploy Coronavirus Business Continuity in your ArcGIS Organization, you will get a series of ArcGIS applications used to understand the

operational capacity of your workforce, monitor the status of your facilities, and communicate disruptions to customers and stakeholders.

Businesses, utilities, and government agencies can configure and share the entire collection of coronavirus business continuity maps and applications; or configure and share only the maps or applications that meet their specific needs.

REQUIREMENTS

WHAT YOU GET

WHAT'S NEW

■8 A3 **■**2 **■**3

Automated deployment option

This ArcGIS Solution can now be quickly deployed in your organization with the ArcGIS Solutions Deployment Tool.

ArcGIS Solutions Deployment Tool

You may be interested in

ArcGIS Solutions includes several related maps and apps that also can be configured in your organization:

= Coronavirus Response

Understanding the Impacts of COVID-19: Five Steps

Step 1	Step 2	Step 3	Step 4	Step 5
Map the Cases	Map the Spread	Map Vulnerable Populations	Map Your Capacity	Communicate with Maps

Getting Started

What to do next

Guidance for launching the solution and template:

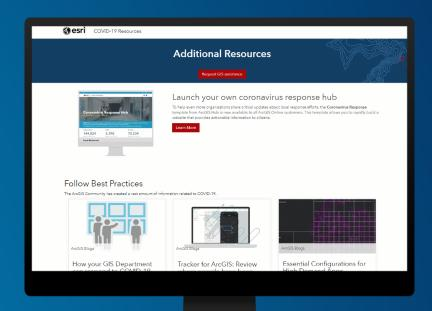
- Blog Post: How to Launch a Coronavirus Response Website Today (https://www.esri.com/arcgis-blog/products/arcgis-hub/sharingcollaboration/how-to-launch-a-coronavirus-response-website-today/)
- ArcGIS Solutions:
 - The Coronavirus Response Solutions
 https://solutions.arcgis.com/local-government/help/coronavirus-response/
 - The Coronavirus Business Continuity Solutions
 https://solutions.arcgis.com/shared/help/coronavirus-business-continuity/
- Solution Webinar: Discuss the New Coronavirus Response Solution (Virtually) https://www.meetup.com/ArcGIS-for-Local-Government/events/269486877/

Other COVID-19 Resources

What to do next

Some helpful resources:

- Website: COVID-19 Resources Hub (<u>https://coronavirus-resources.esri.com/</u>)
- Blog Post: How Your GIS Department Can Respond to COVID-19 (https://www.esri.com/arcgis-blog/products/apps/local-government/how-your-gis-department-can-respond-to-covid-19/)



The Community of Collaboration is Growing Rapidly

Sharing Data, Models, Apps & Methods Across the Web and Social



